





12th Street Station Division of the Little Rock Police Department

December 1, 2019

SHARING THE ROAD THIS HOLIDAY SEASON

Especially as the holiday preparations take or vehicle. place and people hurry out to shop, the people of Little Rock may face congestion, confusion, and conflict in traffic. The streets are busy with cars and trucks, buses and ambulances, motorcycles and bicycles, and even pedestrians. And in some locations, business and residential neighbors have competing traffic needs. Perhaps by reviewing a few of the rules of the road, we can help to keep the holidays merry.

Regarding right of way, pedestrians using a guide dog or carrying a white cane have absolute right of way. A driver must yield to a pedestrian within a crosswalk, and a pedestrian outside a crosswalk must yield to drivers. Regardless of the circumstances, however, drivers must do everything possible to avoid hitting a pedestrian

Traffic lights often cause confusion. A flashing red light means drivers must come to a complete stop, then proceed when safe. A flashing yellow light means drivers must slow down and proceed with caution. A steady red arrow means stop. You may not turn in the direction of the arrow. A steady yellow arrow means drivers should stop if it is safe to do so. A flashing yellow arrow means drivers may turn left but must yield to pedestrians and oncoming traffic. A green arrow means drivers may turn left.

Unless a sign is posted prohibiting the action, drivers may turn right on a red light after making a complete stop and vielding to pedestrians and traffic. With the same limits, drivers may turn left on a red light when turning from a one-way

street onto another one-way street.

Bicyclists must travel on the right side of the road and use the bike lane if one is available, unless making a left turn. Other drivers should give the bicyclist the entire lane, if possible, and may enter a bike lane only to make a right turn.

Speeding and parking can be problematic in residential areas. Unless otherwise posted, the speed limit is 30 mph. Residents may contact police at 918-5100 for temporary speed enforcement and Public Works at 371-4475 for permanent traffic control devices, such as lights, sign age, and speed bumps. In addition, citizens and businesses can post storebought signs on their property.

By sharing the road, we will all get where we want to go, safely and easily. Happy holidays!

Departmental Social Media and Website Information

Instagram: @littlerockpolicedepartment Facebook: Little Rock Police Department

Twitter: @LRpolice

Websites:

https://citizenconnect.littlerock.gov/

www.buildabetterblue.com

www.littlerock.gov/for-residents/police-department/

Tip Lines

Department and local tip lines provide anonymity for residents, students, and business personnel reporting criminal activity and aid the law enforcement process with accumulated intelligence and information.

Tip Line Numbers:

LRPD 501.371.INFO (4636)

12th Street

501.404.3119 (Property Crimes) Narcotics and Vice Unit 501.918.3800 501.340.8477 **Crime Stoppers**

Email tips: asklrpd@littlerock.gov

FROM THE DESK OF CAPTAIN HASKINS

This year was phenomenal, and I welcome 2020 with excitement! We (citizens of Little Rock, community stakeholders, and LRPD) have done a lot of good work. We have seen a significant decrease in Part 1 offenses for the division. I look forward to sharing our report card in January 2020. Let's stay vigilant in our collective efforts to improve the quality of life in

Please welcome Officers C. Gallegos, X. Lewis, D. Ticey, E. Willis, T. Mellinger, and B. Likins who completed their field training. We are pleased with their progress and look forward to seeing their continued development.

As the holiday season begins, please take every safety precaution. There will be lots of vehicles on the roads and congested parking at local businesses and event centers. Package deliveries will increase over the next several weeks. Dedicated officers will be on duty to deter criminal activity and keep everyone safe. Do not hesitate to contact me if necessary at chaskins@littlerock.gov. As always, take care.





Captain Crystal Haskins braiding hair at the Chop with a Cop event



Lieutenant Roger Snook standing by as a barber prepares his client



Officer Lisa Nava enjoying football banter with an instructor and a Chicago fan



Chief Finks and Det. Joel Alicea-Perichi supporting the young student barbers.





Officers Sam Hill and Jesse Hampton riding through River Market, SoMa, and Hanger Hill with Lt. Cody Miller (center).



Special Assignments Unit participating in a food drive



Det. King, COP officers Goodlow & Rawls, and Detectives Alicea-Perichi & O'Neal



A-Shift Days officers enjoyed a Thanksgiving meal at lunch. Officer Thomas Coleman



COP Officers at Stephens Elementary Career Day

DATES AND DETAILS

Stifft by Starlight
(A Holiday Frolic)
Thursday, December 5
5 to 8 p.m.

City of Little Rock Big Jingle
Jubilee Holiday Parade
Saturday, December 7 at 3 p.m.
(Parade route: West Capitol
Street from Broadway to the
State Capitol Complex)
COP officers, mounted patrol,
and police recruits will be
walking the parade route.

Arkansas State Capitol Building Lighting Ceremony Saturday, December 7 6 to 7 p.m.

Cocoa & Carols at Mosaic Templars Cultural Centers Saturday, December 14 10 a.m. to 2 p.m.

Building a Better Blue Written Exam/Physical Endurance Ability Testing October through January 10901 Arch Street See announcement

Little Rock Police Unity Ball Saturday, March 28, 2020 Tickets: Irpolicefoundation.org

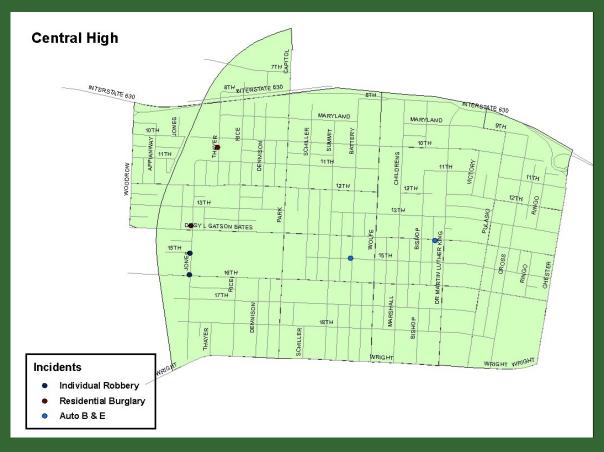




NEW COURT TO SERVE MISDEMEANOR OFFENDERS WITH MENTAL ILLNESS

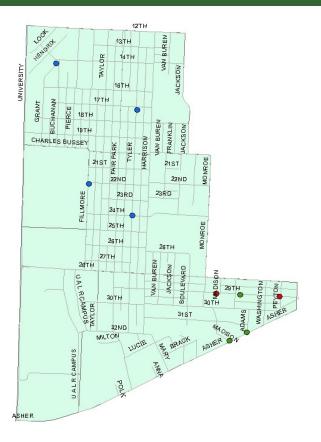
Little Rock District Court—Criminal Division announced the creation of the Pulaski County Mental Health Court to serve high-risk/high-needs persons who have misdemeanor charges and who suffer from mental illnesses or disorders. For more information or for attorneys to refer potential clients, please contact Mental Health Court Program Coordinator Natalie Short at 501-391-4573 or via email at nshort@littlerock.gov.

Neighborhood Association Crime Statistics Maps for October (No map is shown if no Part 1 crime occurred)





Fair Park



Incidents

- Aggravated Assault
- Auto B & E
- Stolen Vehicle

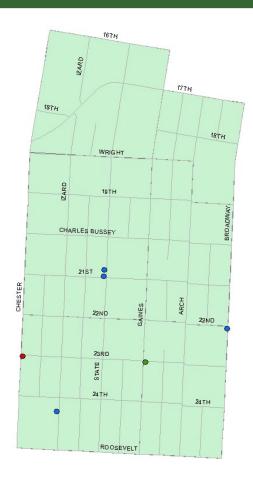
Forest Hills



Incidents

Residential Burglary

Gaines and Arch



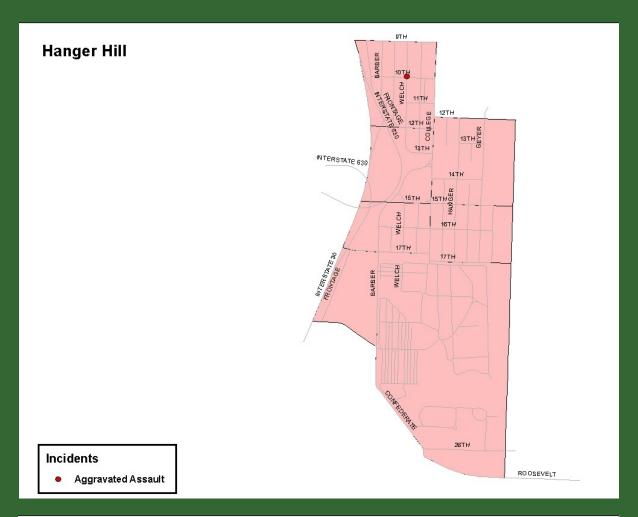
Incidents

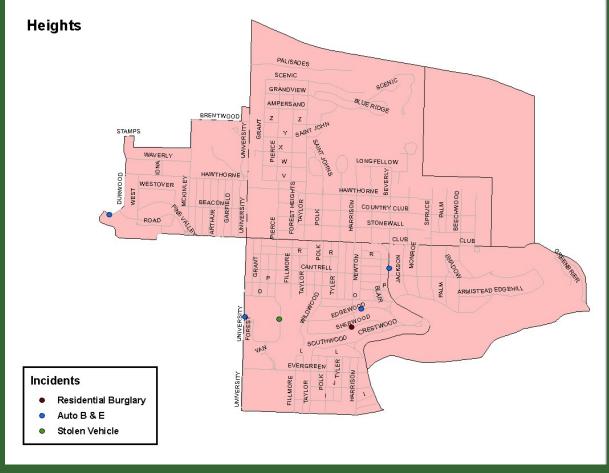
- Aggravated Assault
- Auto B & E
- Stolen Vehicle

Goodwill

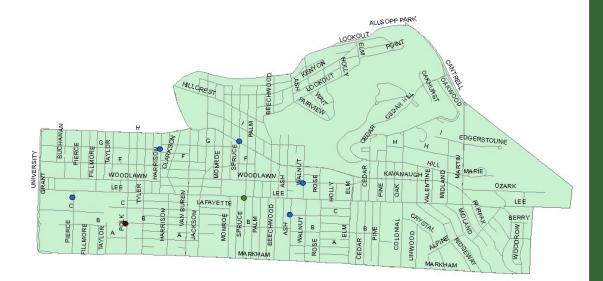


- Aggravated Assault
- Individual Robbery
- Auto B & E





Hillcrest



Incidents

- Residential Burglary
- Auto B & E
- Stolen Vehicle

Hope 12TH 12 TH 13TH JEFFERSON JACKSON 137H 14 TH WASHINGTON 14 TH 14 TH 157H 157H CARLTON 16)TH 16TH MONROE CONE PRINCETON PEYTON PINEWOOD 177H GREEN MEADOW 18TH TULANE 18TH WASHINGTON LEWIS GRAND 197H CHARLES BUSSEY Incidents Residential Burglary Stolen Vehicle

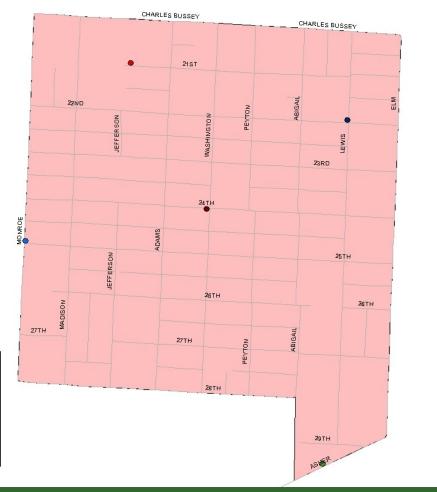
Love



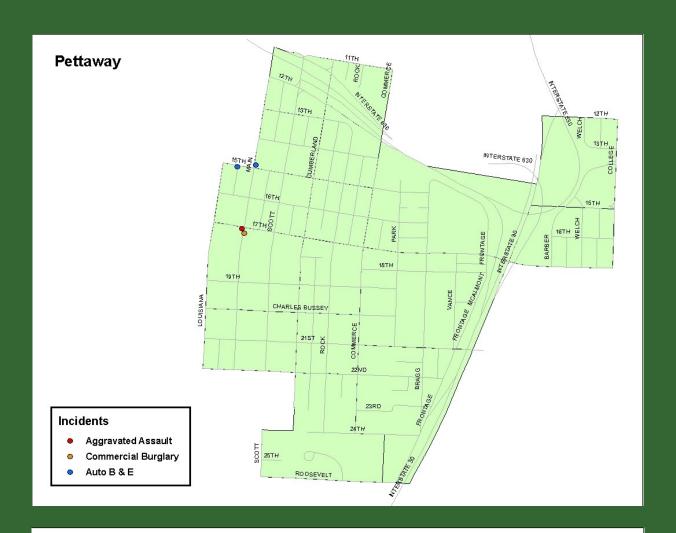
Incidents

- Aggravated Assault
- Auto B & E

Midtown



- Aggravated Assault
- Individual Robbery
- Residential Burglary
- Auto B & E
- Stolen Vehicle



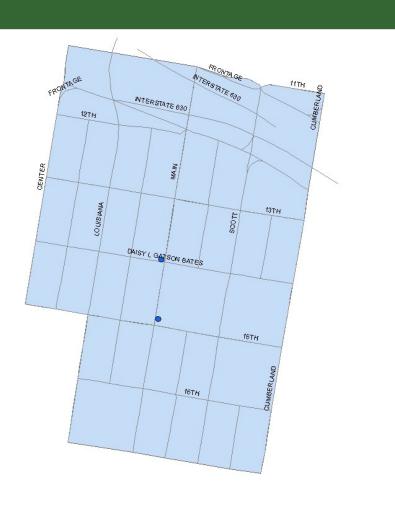
Pine to Woodrow



Incidents

Auto B & E

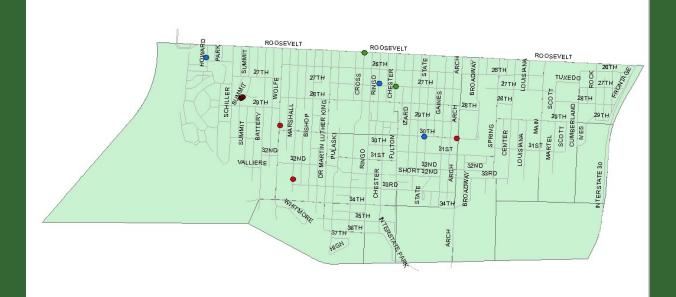
SOMA



Incidents

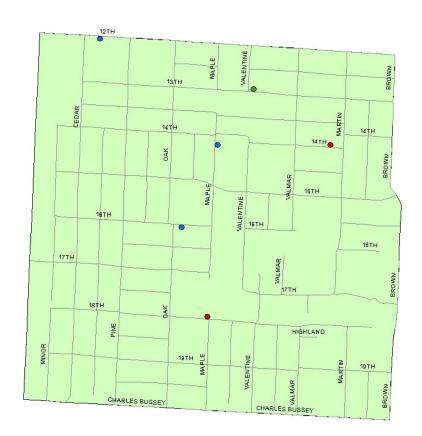
Auto B & E

Southend



- Aggravated Assault
- Residential Burglary
- Auto B & E
- Stolen Vehicle

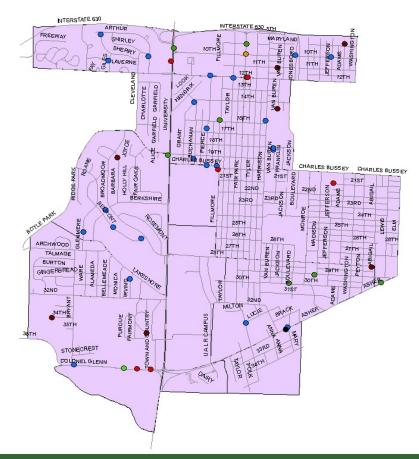
Stephens



Incidents

- Aggravated Assault
- Auto B & E
- Stolen Vehicle

University District



- Homicide
- Aggravated Assault
- Business Robbery
- Commercial Burglary
- Residential Burglary
- Auto B & E
- Stolen Vehicle

